AlphaMINDS Docking

Software suite



- Based on in-house developed automation and connecting platform Lynx
- Easily allows the user to quickly switch between predefined modes
- Comes with full Conning application to have important information at you fingertips.





JRC Europe

EVERGREE

EVE

CMAC

Category All vessel types





یکتیک Workboats



jrc-world.com

Features

Our new Docking software is the second member of applications of our powerful all-in-one software suite AlphaMINDS (Multifunctional Information Navigation Display System). This Docking application can be used within the complete suite or as a standalone application. The Docking screen contains all information needed for safe navigation during the docking procedure of a vessel.



- Heading
- Rate-of-Turn
- Propulsion information

- Path prediction
- Vessel speed (transversal)
- Vessel position

Docking technology |

The AlphaMINDS Docking application is capable to plot a scale model of the vessel itself at the exact position in a ENC chart with a calculated prediction of the path of the vessel including the distance from vessels' hull to the quay as reference into the current map. The officer on watch is now able to have a good overview of the vessel when it enters the harbour and starts docking procedures. When a vessel is equipped with this product, the captain or officer on watch has almost similar information as a local pilot and available in every situation.

Based on Lynx



The software of AlphaMINDS and thus the Docking, is based on our in-house developed automation and connecting platform Lynx, specific designed as maritime SCADA software for monitoring and controlling all kinds of equipment onboard a vessel. Integrated in Lynx is the OpenBridge design guideline that will give a better user experience with regards to design, styling and easy recognition of indicators, messages, alarms of the graphical user interface (GUI). Consistency across systems is an essential aspect for reducing human errors and this will contribute to an improvement of the quality of ship bridges, the work environment for seafarers and overall ship safety.

Nr Luvehaven HBR

Path prediction

AlphaMINDS Docking is provided with a predictor of the vessels path. The predictor shows the predicted position ahead based on the current speed, acceleration and turning speed of the vessel and can plot ghost ships and curved lines into the chart. As soon as any of this data changes e.g., more thrust is applied during maneuvering, the prediction is immediately recalculated and modified on the chart in real time. The user will be able set this predictor in 10, 20, 30 and 60 seconds ahead.

Modes

AlphaMINDS Docking easily allows the user to quickly switch between predefined modes whereby the experience is further enhanced.

Auto mode

In auto mode the application automatically switches between different predefined modes depending on the vessel's parameters which are monitored and analyzed at any time within AlphaMINDS Docking.

Voyage mode

Provides information during normal navigation or sailing such as a zoomed-out chart for overview situations.

Lock approach

A prediction tool that will help a captain approach a lock. This option shows two lines extended straight ahead from the ship. This can be used, for example, when approaching a lock to see if the ship is directly in front of it. Of course, it also works well when approaching the quay to see if the ship is straight or next to the quay when mooring.



- Detailed and zoomed-in chart info.
- Bow, stern and forward and longitudinal speed displayed in cm/sec.
- Automatic distance lines to measure from vessel to shore or objects in the chart.
- Shows two lines extended straight ahead of the ship that can be used, for example, when approaching a lock or a narrow channel to see if the ship is directly in front of it and well aligned.

Harbor mode

This mode automatically zooms in on the map and displays various tools that offer the user many details.

- Detailed and zoomed-in chart info.
- Bow, stern and forward and longitudinal speed displayed in cm/sec.
- Vessel lines, lines indicating the predicted path from four predefined points on the vessel.

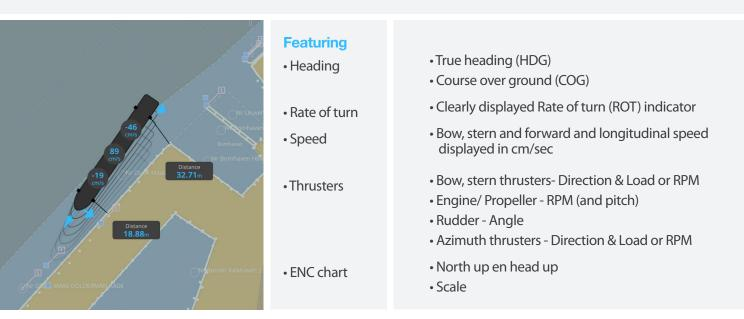


Docking mode

The Docking application is divided into screens with tabs available in day, dusk or night theme that give the user a complete overview of the most important information at the time it is most relevant. This information from ship-systems is presented in the different screen modes.

Involves zooming in on the map and displaying various tools that offer the user many details to maneuver.

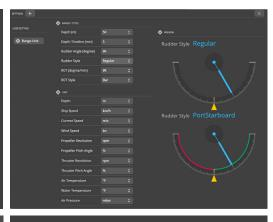
- Detailed and zoomed-in map info
- Bow, stern and forward and longitudinal speed displayed in cm/sec
- Automatic distance lines to measure from vessel to shore or objects in the chart
- Prediction of vessels path with ghost ships



Customization

During the early design of our Lynx platform, a well-thought-out software architecture was developed. As a result, applications based on Lynx (such as Docking) can be built in a very flexible way.

Even with the standard out-of-the-box Conning software, the user will have possibilities to set and customize some preferences like units, but also the range scales of presented data.



Tailor-made GUI with widgets (add-ons) can be designed to your needs, delivered, and implemented in a reasonable amount of time with the possibility to expand later if necessary.

| ≡ AlphaMINDS Settir | ngs > AIS > Fea | tures | |
|-----------------------|-----------------|-----------------------|---|
| ← AIS | | Features | |
| Features | | AIS Visibility | |
| Filters | | Show Targets | |
| | | | |
| | | Range Marks | |
| | | Visibility Range Mark | |
| | | Activation Range Mark | • |
| | | Danger Range Mark | • |
| | | | |
| | | Target Features | |
| | | Show Target Outline | |
| | | Show Heading Line | |
| | | Show Turn Indicator | |
| | | | |

Units

- Ship speed cm/s, kn, km/h
- Propeller revolution rpm, min-1
- Propeller pitch angle %, °
- Thruster revolution rpm, min-1
- Thruster pitch angle %, °

Range - Scale

- Rudder angle
- Rate-of-Turn scale
- Engine scale
- Thruster scale


GNSS receiver

When it comes to berthing a vessel, measurement of low speed, precise heading and Rate of Turn these results are of utmost importance to the officer on watch or pilot and for this reason a standard GNSS receiver might not suffice.

The new CT-104 GNSS-receiver is a modular system in terms of the number of units, thus antennas and integrates multi-band GNSS and real time kinematics (RTK) technology. Depending on the number of these units connected to the Ethernet network, the GNSS receivers will provide data on precise positioning, accurate heading and it will also bring redundancy to the vessel.

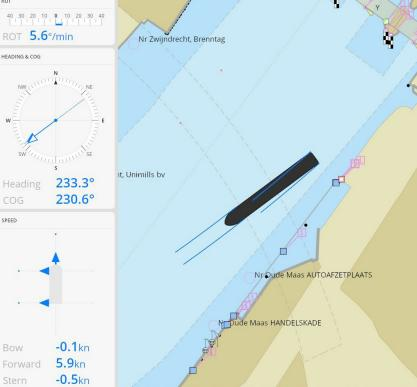


The GNSS receiver calculates the position by combining and using the signals from GPS, Glonass, BeiDou and Galileo.





You can connect the High-Precision RTK GNSS Antenna to the CT-104 GNSS-receiver. This seven-frequency survey antenna integrates GPS (L1 & L2) and GLONASS (G1 & G2), Galileo (E1/E5b) and BeiDou (B1 & B2 & B3) can be widely used in geodetic surveys and thus are ideal for the docking application.



System overview

We offer AlphaMINDS Docking as a combined hardware and software bundle, a complete solution that provides what you need. This bundle consists of an IEC90645 certified marine computer with pre-installed AlphaMINDS Docking and Conning software and a licence with a secure dongle for running the applications.

Our new GNNS receiver (sold separately) will generate data on accurate positioning and heading. Furthermore, all other necessary data will have to be delivered to the computer via a LAN interface (consult our sales or support team for advice on the necessary peripherals if this is not available). Once the computer and the GNNS receiver is connected to the ship's network, the docking software will present the ship's data.

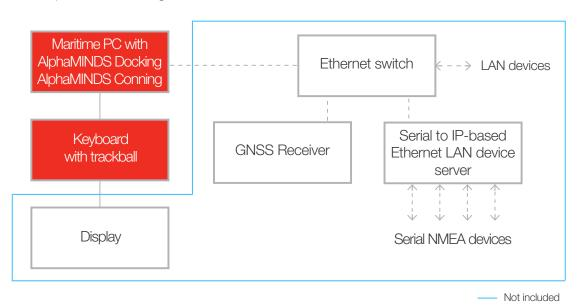


Diagram for AlphaMINDS Docking hardware bundle

If you wish to add the Docking software to an existing AlphaMINDS installation, we can also supply separate Docking software. However, you should always have a version of AlphaMINDS Conning installed or yet to be installed on the same computer with which you get the Lynx license and secure dongle.

| In the box AlphaMINDS Docking bundle Consist of: AlphaMINDS Docking Software AlphaMINDS Conning Software with Lynx | G-009374 G-021332 G-007680 | Optional • AlphaMINDS - Docking software* High accuracy GNSS receiver • GNSS High-Precision • Multi-band RTK antenna | G-021332 G-009636 G-021655 |
|--|----------------------------------|--|----------------------------------|
| Software license and secured dongle Computer 4U IntelQ370 Intel i5-10500TE 8 GBRAM, 240GBSSD, WIN10 Keyboard with backlit & 25mm trackerball | G-021717 G-008141 | * AlphaMINDS Conning Software with Lynx Software i secured dongle (G-007680) must be installed to use A | |

Specifications

AlphaMINDS Docking bundle

This bundle consists of an IEC90645 certified marine computer with pre-installed AlphaMINDS Docking and Conning software and a secured dongle for running the application.

| AlphaMINDS Docking bundle | | | |
|---------------------------|--|--|--|
| Software | AlphaMINDS Docking | | |
| | AlphaMINDS Conning | | |
| | Lynx Software license - Secured USB dongle | | |
| | | | |
| Computer | Marine grade and fanless computer with multi power: 100-240VAC 50/60Hz + 24VDC | | |
| Operating System | Pre-installed Windows 10 - 64Bit IoT version with latest updates or better | | |
| Processor (CPU) | Intel® Core™ i7-9700E, 8-Core or with a similar or better performance | | |
| Memory | 8 GB | | |
| Storage | 240 GB SSD | | |
| Graphics card | Compatible with DirectX 12 or later with WDDM 2.0 driver, OpenGL 3.5 or better | | |
| Certification | IEC 60945 4th (EN 60945:2002), IACS E10 EN61162, EU RO MR - Mutual Recognition, DNV GL - Det Norske Veritas, ABS - American Bureau of Shipping, CCS - China Classification Society, BV - Bureau Veritas, ClassNK - Nippon Kaiji Kyokai | | |
| | | | |

AlphaMINDS Docking software

Docking software to be used as part of an existing AlphaMINDS installation.

| Operating System | Windows 10 - 64Bit versions with latest updates or better |
|------------------|---|
| Processor (CPU) | 64-bit architecture, 8-Core or more |
| System Memory | 8 GB or higher |
| Storage | 16 GB free disc space |
| Graphics card | Compatible with OpenGL 3.5 or better |
| Certification | IEC 60945 |
| | |
| | |

| Display aspect ratio | 1920 × 1080 pixels |
|----------------------|--|
| | 1920 × 1200 pixels |
| | (for standard conning, other aspect ratio's possible on request) |

¹Specifications are based on the minimum requirements of the application

Specifications

GNSS receiver

High accuracy GNSS receiver to be used as part of AlphaMINDS Docking system or as a stand-alone unit.

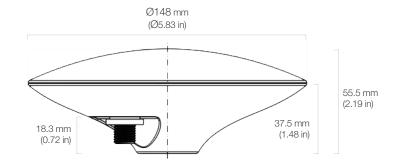
| GNSS receiver | |
|--------------------------------|--|
| System configuration | Easy web-based configuration |
| Receiver type | 184-channel: GPS L1C/A L2C, GLO L1OF L2OF, GAL E1B/C E5b, BDS B1I B2I, QZSS L1C/A L1S L2C, SBAS L1C/A |
| Nav. update rate | RTK 8Hz (up to 20 Hz ¹) |
| Position accuracy ² | RTK 0,05 m + 1 ppm CEP |
| Convergence time ² | RTK < 10 sec |
| Anti-jamming | Active CW detection and removal onboard band pass filter |
| Anti-spoofing | Advanced anti-spoofing algorithms |
| Supported antennas | Active |
| Nominal Impedance | 50Ω |
| Serial data | IEC 61162 (NMEA) |
| LAN | IEC 61162-450 (LWE) |
| Dimensions (WxHxD) | 45x118x137 mm |
| Weight | 160g |
| Connectors | TNC female – active antenna connection RJ-45 – LAN connection (10/100 Mbit) USB port (Mini; only for firmware updates) Phoenix Contact MSTB series– Serial connection |
| Mounting | DIN rail |
| Operating Temperature | -5° C to +55° C |
| Storage Temperature | -25° C to +70° C |
| Humidity | Up to 95% (at 40° C) |
| IP-rating | IP22 |
| | |

1 The highest navigation rate can limit the number of supported constellations

2 Depends on atmospheric conditions, baseline length, GNSS antenna, multipath conditions, satellite visibility, and geometry

GNSS antenna

High accuracy GNSS receiver to be used as part of AlphaMINDS Docking system or as a standalone unit.



| Signal received | GPS L1/L2, GLONASS L1/L2, Galileo E1/E5b, BeiDou B1/B2/B3, QZSS L1, SBAS L1 |
|-----------------------|---|
| Nominal Impedance | 50Ω |
| Dimensions | Ø148*55mm |
| Weight | 360g |
| Connector | TNC female |
| Mounting | BSW5/8"-11 screw, 12-14mm |
| Operating Temperature | -40 ~+70 |
| Storage Temperature | -55 ~+70 |
| Humidity | 95% non-condensing |
| IP-rating | IP67 |
| | |





www.jrc-world.com

Centers of Excellence

JRC (Japan Radio Co.,Ltd) 1-7-32 Tatsumi, Koto-ku Tokyo 135-0053 Japan +81 3 5534 7800

JRC/Alphatron Marine B.V. Schaardijk 23 3063 NH Rotterdam The Netherlands +31 10 453 4000 JRC Shanghai Co.,Ltd. Floor 9-A Building C2 Shanghai International Trade Center 1599 New Jinqiao Road Pudong, Shanghai, China 201206 +86 21 2024 0607

JRC South East Asia 59 S, Tuas South Avenue Ho Lee Industrial Development 637418 Singapore Singapore +65 6863 0335 JRC/ProNav AS Hovlandsveien 52 4374 Egersund Norway +47 5146 4300

JRC Americas 1205 Butler Road TX 77573 Houston United States of America +1 281 271 4600